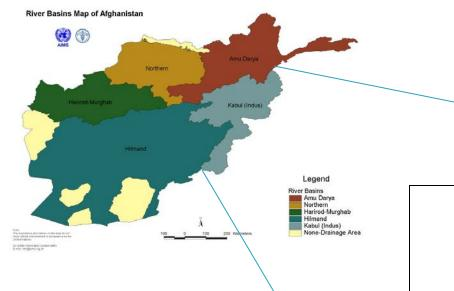
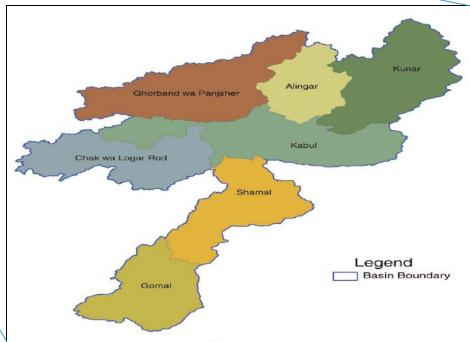
# A Glance at Kabul River Basin Through IWRM Spiral

## Basin Wise Afghanistan Map



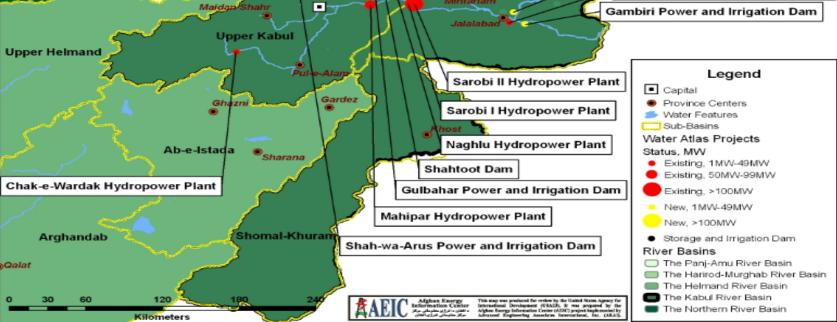
#### **Some Features**

Catchment Area (Sq Km) 76908
Population (% of country) 35
Population Density 93



### Kabul River Basin and

<u>Tributaries</u> USAID > The Kabul River Basin Jabul-e-Seraj Power and Irrigation Dam Lower Kunduz Kokcha Baghdara Power and Irrigation Dam Upper Kunduz Kalagoosh Power and Irrigation Dam Charikar Power and Irrigation Dam Lower Kabul Bamyan Balkhab Maidan Shahr ▣



Asadabad Hydropower Plant

Kama Power and Irrigation Dam

Daronta Power and Irrigation Dam

Major tributaries Kunar, Loga, Kabul and **Panjsher** 

## Comparison with other Basin

